WOOD RIVER, Saskatchewan





N R E

ECONOMIC CAPACITY PROFILE

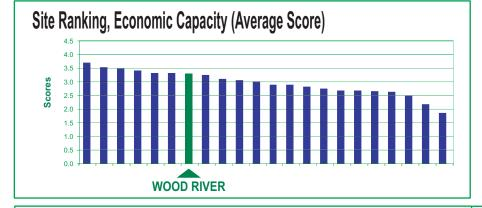
Population (2001): 370

Unemployment (2001): 3.8%

Settlement pattern: Concentrated

The New Rural Economy2 Project looked at the vitality of 20 rural sites across Canada. We used four variables and twenty indicators to assess local capacities to support economic development. The graphs on this page show the results for Wood River.

The chart to the left shows an overall ranking of the 20 NRE rural sites. The charts below show different views of the same data. Use the colour scheme (or shading) to compare charts.



VARIABLES and INDICATORS

ENTREPRENEURSHIP

SE Level of self-employment

MF Access to micro-financing

Level of non-primary employment

HUMAN RESOURCES

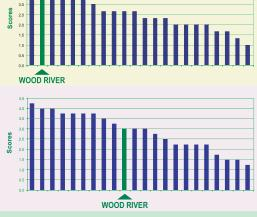
ED Education level

LM Labour market (employment level)

CL Proximity to College

UN Proximity to University

Site Ranking By Variable

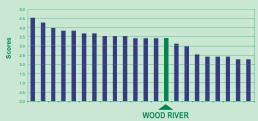


INFRASTRUCTURE

- TR Access to transportation
- Availability of public services
- **CO** Level of communications
- PB Access to public buildings
- Proximity to high school
- WS Water/sewage service levels
- **HW** Proximity to major highway

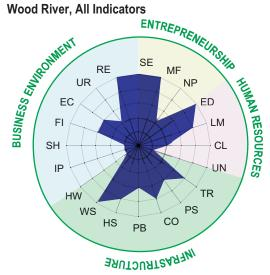
BUSINESS ENVIRONMENT

- Access to industrial park
- SH Level of commercial shopping
- FI Access to financial institutions
- EC Access to economic dev't agencies
- UR Proximity to urban centre
- Concentration of retail activity





Wood River, All Indicators



Wood River, Average Score by Variable

