NEGUAC, New Brunswick





N R E

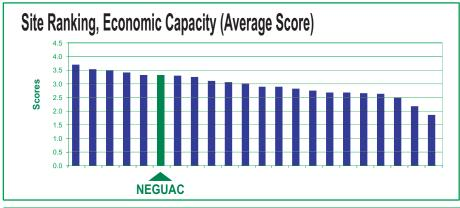
ECONOMIC CAPACITY PROFILE

Population (2001): 1,697 Unemployment (2001): 231%

Settlement pattern: Linear, multi-centred

The New Rural Economy2 Project looked at the vitality of 20 rural sites across Canada. We used four variables and twenty indicators to assess local capacities to support economic development. The graphs on this page show the results for Neguac.

The chart to the left shows an overall ranking of the 20 NRE rural sites. The charts below show different views of the same data. Use the colour scheme (or shading) to compare charts.



VARIABLES and INDICATORS

ENTREPRENEURSHIP

SE Level of self-employment

MF Access to micro-financing

NP Level of non-primary employment

HUMAN RESOURCES

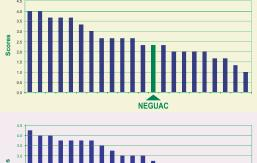
ED Education level

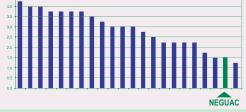
LM Labour market (employment level)

CL Proximity to College

UN Proximity to University

Site Ranking By Variable





INFRASTRUCTURE

TR Access to transportation

PS Availability of public services

CO Level of communications

PB Access to public buildings

HS Proximity to high school

WS Water/sewage service levels

HW Proximity to major highway

BUSINESS ENVIRONMENT

IP Access to industrial park

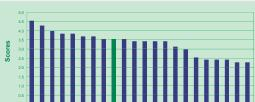
SH Level of commercial shopping

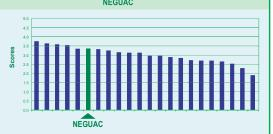
FI Access to financial institutions

EC Access to economic dev't agencies

UR Proximity to urban centre

RE Concentration of retail activity





Neguac, All Indicators ENTREPRENEURSHIB HWWS HS PB CO TR PS AMOLONALS 484M



