CARDEN, Ontario





Site Ranking, Economic Capacity (Average Score) 4.0 3.5

N R E

ECONOMIC CAPACITY PROFILE

Population (2001): 888

Unemployment (2001): 11.6%

Settlement pattern: Multi-node, some dispersed

The New Rural Economy2 Project looked at the vitality of 20 rural sites across Canada. We used four variables and twenty indicators to assess local capacities to support economic development. The

graphs on this page show the results for Carden. The chart to the left shows an overall ranking of the 20 NRE rural sites. The charts below show different

views of the same data. Use the colour scheme (or

shading) to compare charts.

Carden, All Indicators

VARIABLES and INDICATORS

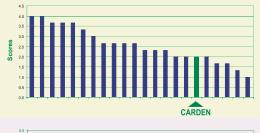
ENTREPRENEURSHIP

SE Level of self-employment

MF Access to micro-financing

Level of non-primary employment

Site Ranking By Variable



HUMAN RESOURCES

ED Education level

LM Labour market (employment level)

CL Proximity to College

UN Proximity to University



INFRASTRUCTURE

TR Access to transportation

Availability of public services

CO Level of communications

Access to public buildings

Proximity to high school

WS Water/sewage service levels

HW Proximity to major highway

BUSINESS ENVIRONMENT

Access to industrial park


SH Level of commercial shopping

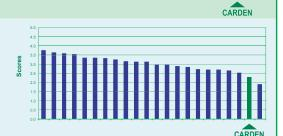
FI Access to financial institutions

EC Access to economic dev't agencies

UR Proximity to urban centre

Concentration of retail activity





ENTREPRENEURSHIP BUSINESS ENTHURIBLE AND THE PARTY AND THE PA HUMAN RESOURCES UR LM CL ΙP UN TR HW PS CO HS ANTOURT SARTHI Carden, Average Score by Variable

JALL STRUCTURE

Sources: NRE Database (2003); Statistics Canada Census 2001